SOUTHERN REGION TRAILS

LOST DOG WASH TRAILHEAD

Emergency Markers

High Voltage Towers

Scenic Points No Parking

P Parking

----- Preserve Boundary • • • Maricopa Trail

PLAN YOUR ROUTE **EMERGENCY MARKERS**



These markers are posted throughout the Preserve and are labeled on the map. Reference the nearest marker to assist emergency personnel in identifying your location.

TRAIL SEGMENTS

Trail segments are divided between emergency markers and labeled with the length in miles. Add the segments together to determine the total length of your route.

ELEVATION ABOVE SEA LEVEL

Use these labels to understand the elevation change (gain or loss) (1,124') between trail segments and determine the level of difficulty you will experience along the trail.

MARICOPA TRAIL

This 315 mile trail loops the Phoenix Metro area and links nine of Maricopa County's Regional Parks. For more info please visit: Maricopa.gov/parks/MaricopaTrail.

TRAIL GUIDELINES



Yield to horses. Sudden movements or loud noises could startle them.



Bicyclists and trail runners should travel at safe speeds and yield to all others. Slow down and announce your approach.



Motorized vehicles, including electric bicycles, are prohibited.

Please be courteous and share the

trail. When in doubt, give others the

right of way.

animals.



Protect the Preserve. Stay on the trail, avoid wet or muddy trails and do not disturb or remove plants, rocks or

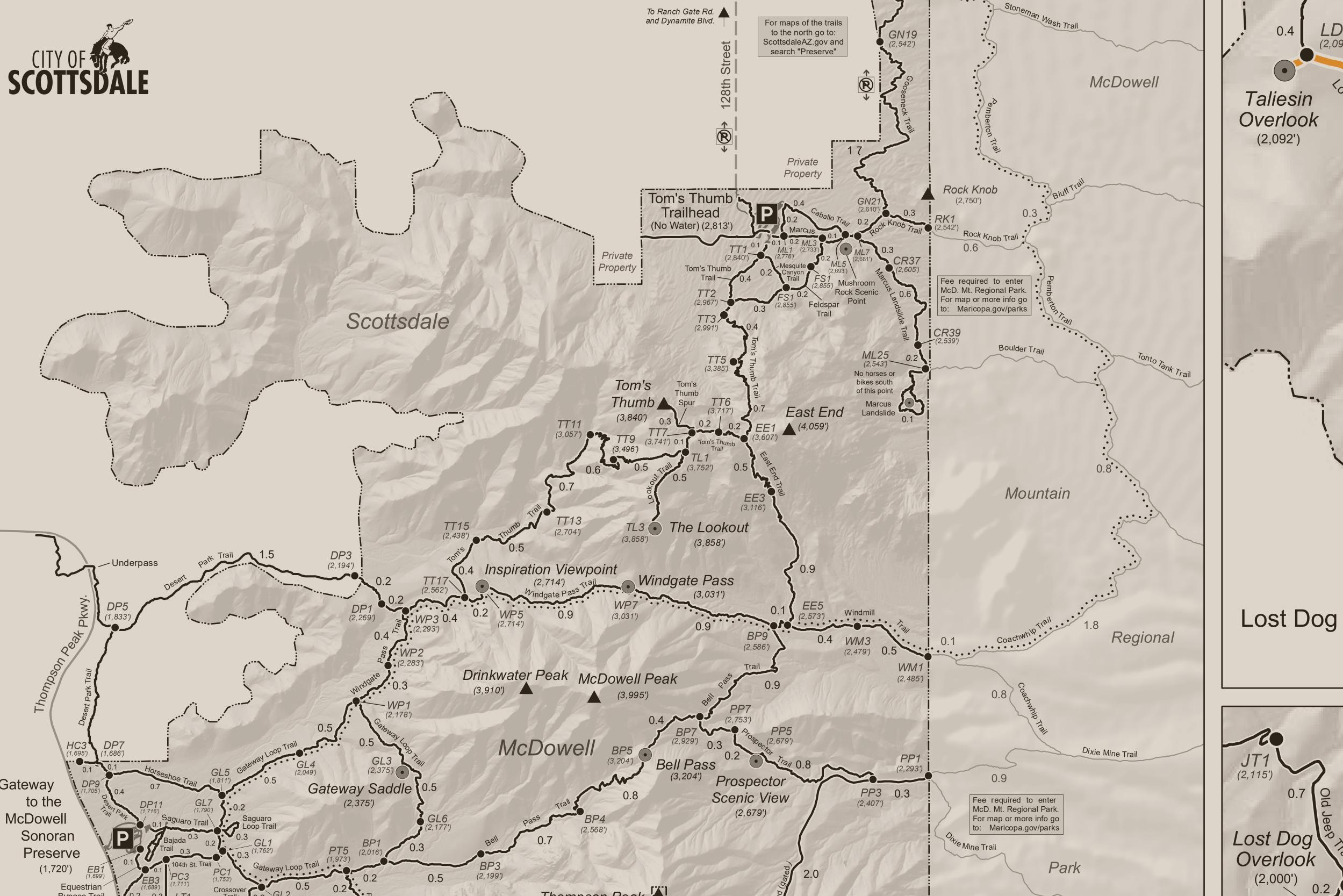


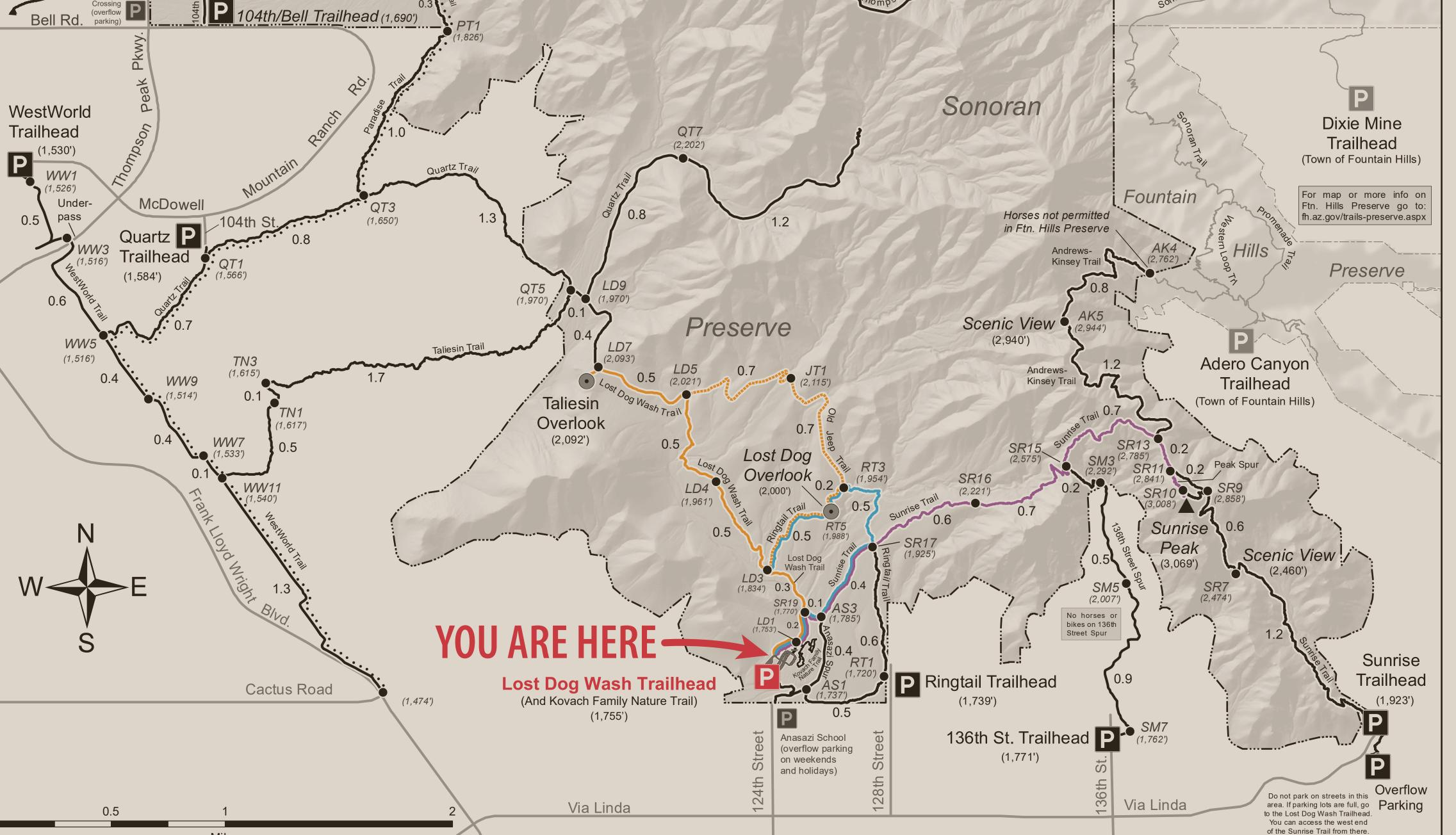
Dogs must be on a leash at all times. Please pick up after your dog. There is no Poop Fairy. 🥕

HOURS



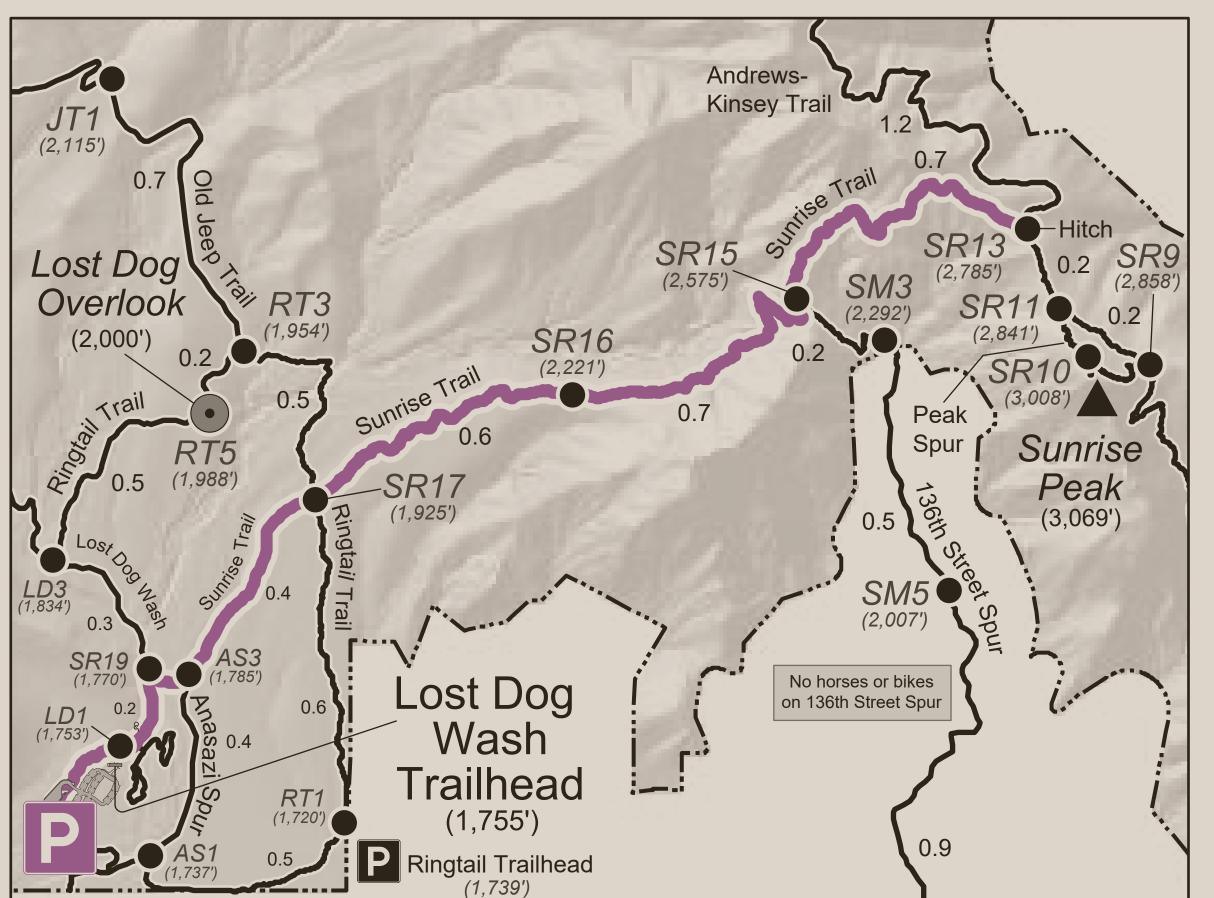
The Preserve is open only during daylight hours. Nighttime use is reserved for the wildlife.





Notice: This map is for general information purposes only. The City of Scottsdale does not warrent its accuracy, completeness, or suitability for any particular purpose. Trails, boundaries, and other locations are approximate and subject to change. Copyright 2019 City of Scottsdale, Arizona. All rights reserved.





Sunrise

12101 N. 145th Way

Tom's Thumb

23015 N. 128th St.

WestWorld

15939 N. 98th St.

EASY ROUTE







RINGTAIL TRAIL/LOST DOG OVERLOOK LOOP

This relatively easy loop trail takes you to the Lost Dog Overlook and affords outstanding views of the higher peaks of the McDowell Mountains to the north, and the Lost Dog Wash bajada to the south, and even views to the distant San Tan Mountains. This route is very rocky and users should plan accordingly.

2.3 miles

ELEVATION CHANGE:

30 minutes 247 feet

MODERATE ROUTE



Route: Lost Dog Wash/Taliesin Overlook/Lost Dog Wash

LOST DOG WASH TRAIL TO TALIESIN OVERLOOK

On this route you will parallel the Lost Dog Wash as it spills out of the McDowell Mountains. Your destination is the Taliesin Overlook, where you will enjoy scenic views of north Scottsdale and Phoenix to the west. You will also catch a distant glimpse of Frank Lloyd Wright's desert masterpiece, Taliesin West, from the overlook. This route is very rocky and users should plan accordingly. Taking the alternate route back on Old Jeep Trail will add 1.1 miles to the route.

4.1 – 5.2 miles

1 hour

337 feet

DIFFICULT ROUTE





Route: Lost Dog Wash/Sunrise/SR13/Sunrise/Lost Dog Wash

SUNRISE TRAIL TO SR13

From its junction with the Lost Dog Wash Trail, the Sunrise Trail climbs steadily along mountain ridges studded with lush Sonoran Desert vegetation. This route is steep and very rocky in places with several sets of switchbacks. Recommended for experienced and well prepared users only.

ROUND TRIP: APPROXIMATE TIME: * ELEVATION CHANGE:

1300 feet

1.5 hours 5.8 miles

* Calculated on horse pace of 4 to 5 MPH.

Trailhead Addresses Gateway 18333 N. Thompson Pk. Pkwy. **Lost Dog Wash** 12601 N. 124th St. Quartz 10215 E. McDowell Mt. Ranch Rd. Ringtail 12300 block of N. 128th St.



Know how to check for

and your horse's

Share your planned route note that cell service can

Valuables like keys are commonly lost in the Preserve when they are dropped or fall out of pockets. Make sure all items are secured or packed before beginning

Keys

For more information, go to ScottsdaleAZ.gov and search 'Preserve'